District 1 2024 Program



District 1 Current and Projected

2024 Projects Bid to Date

$$(6) = $3,223,160$$

Projected Remaining 2024 Letting

$$(62) = $264,034,000$$



Project Types & Current Status

Projects let to date (2/15/2024)


- Safety Project 2
- Local Project 1
- Bridge Project 3

Projects not let to date (2/15/2024)

- Paving Projects 19
- Bridge Projects 19
- Bicycle & Pedestrian Projects 1
- Districtwide Projects 4
- Safety Projects 6
- Local Projects 13



Crawford County





I-79: Mercer Co Ln to the Geneva Swamp Br (ECMS #76858)

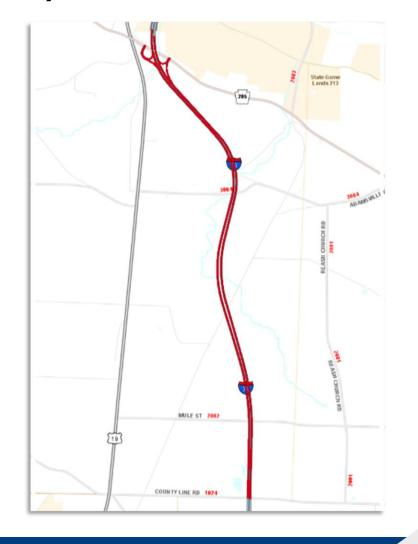
Restoration:

9.68 miles on Interstate 79 from the Mercer County line to the Geneva Swamp Bridges in Greenwood and Union townships.

• Let: 02/29/2024

• Estimated Cost: \$10M - \$20M

• ANTP: 04/15/2024





SR 886: Oak Street to Henry Road (ECMS #119819)

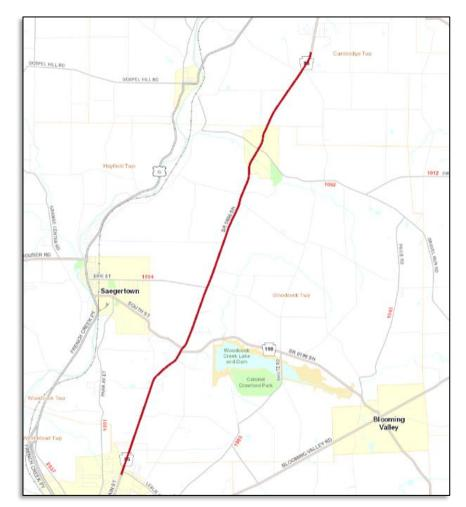
Resurfacing:

8.89 miles; State Route 886 (Main Street) from Oak Street to Henry Road in the City of Meadville, Woodcock Borough, Cambridge Township, West Mead Township, and Woodcock Township.

• Let: 03/28/2024

• Estimated Cost: \$1M - \$5M

• ANTP: 05/13/2024





SR 102: US 6 to SR 98 (ECMS #114035)

Resurfacing:

4.29 miles; State Route 102 (Cussewago Road) from US Route 6 to State Route 98 in Vernon Township.

• Let: 05/09/2024

• Estimated Cost: \$1M - \$5M

• ANTP: 06/24/2024





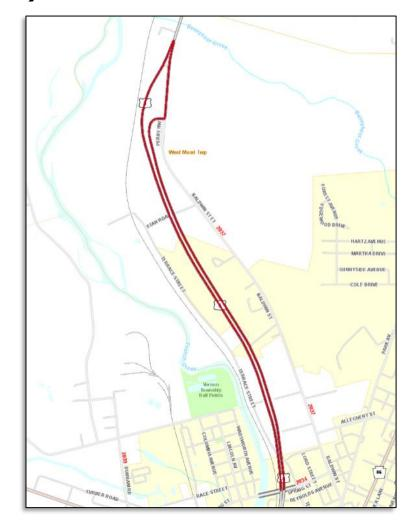
US 6: Spring St. - Baldwin St. Ext (ECMS #85776)

Reconstruction:

5.01 miles; US Route 6 (French Creek Parkway) from State Route 2034 (Spring Street) to State Route 2037 (Baldwin Street Extension) in the City of Meadville and West Mead Township.

• Let: 06/06/2024

• Estimated Cost: \$10M - \$20M





Crawford County Safety Program

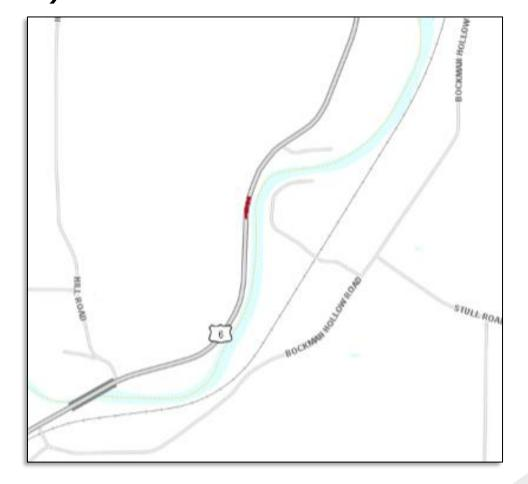
US 6: Slide (#3) (ECMS #90275)

Safety Improvement:

0.55 miles; US Route 6 (Grand Army of the Republic Highway) half-way between the Borough of Saegertown and Venango in Hayfield Township.

• Let: 06/06/2024

• Estimated Cost: \$250K - \$500K





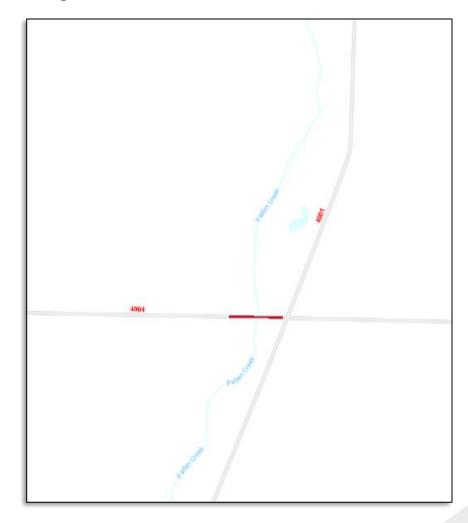
SR 4004 Bridge over Paden Creek (ECMS #97123)

Bridge Rehabilitation:

State Route 4004 (Center Road) Bridge over Paden Creek in Conneaut Township. The bridge is 48 feet in length.

• Let: 06/06/2024

• Estimated Cost: \$1M - \$5M





Crawford County Safety Program

SR 8 and SR 77 Intersection (ECMS #109996)

Safety Improvement:

The intersection of State Route 8 and State Route 77 in Bloomfield Township.

• Let: 06/13/2024

• Estimated Cost: \$1M - \$5M





SR 2019 Bridge/East Branch of Sugar Creek (ECMS #57979)

Bridge Rehabilitation:

Superstructure replacement of the State Route 2019 (LeBeouf Road) Bridge over Sugar Creek East Branch in Troy Township. The bridge is 45 feet in length.

• Let: 07/11/2024

• Estimated Cost: \$500K - \$1M

• ANTP: 08/26/2024





US 6: SR 618 to US 19 (ECMS #110842)

Resurfacing:

11.69 miles of resurfacing on US Route 6 (Grand Army of the Republic Highway) from State Route 618 to US 19 in Conneaut Lake Borough and Sadsbury and Vernon townships.



• Let: 07/25/2024

• Estimated Cost: \$5M - \$10M

• ANTP: 09/09/2024



US 6 French Creek Bridge #1 (ECMS #573)

Bridge Replacement:

US Route 6 (French Creek Parkway) Bridge #1 over French Creek in Hayfield and Woodcock townships. The bridge is 300 feet in length.

• Let: 09/12/2024

• Estimated Cost: \$5M - \$10M

• ANTP: 10/28/2024





SR 1015: Bridge over French Creek Tributary (ECMS #97065)

Bridge Replacement:

State Route 1015 (Fry Road)
Bridge over French Creek
Tributary in Cussewago
Township. The bridge is 10 feet
in length. This is the
lead project letting with
ECMS #420.

• Let: 11/07/2024

• Estimated Cost: \$250K - \$500K

• ANTP: 12/23/2024





SR 1007 over Federal Run (ECMS #420)

Bridge Replacement:

State Route 1007 (Rockdale Road) Bridge over Federal Run in Bloomfield and Rockdale townships. The bridge is 22 feet in length. This project is letting with ECMS #97065. With #97065 as the lead.

• Let: 11/07/2024

• Estimated Cost: \$250K - \$500K

• ANTP: 12/23/2024





SR 2039: Dunham Road Bridge (ECMS #516)

Bridge Replacement:

State Route 2039 (Dunham Road) Bridge over Cussewago Creek in Vernon Township. The bridge is 157 feet in length.

• Let: 12/12/2024

• Estimated Cost: \$5M - \$10M

• ANTP: 01/27/2025





ERIE COUNTY





Erie County Bridge Program

SR 4103 Bridge over I-90 (ECMS #72374)

Bridge Preservation:

State Route 4103 (Bargain Road) bridge over Interstate 90 in McKean Township. The bridge is 200 feet in length.

• Let: 03/14/2024

• Estimated Cost: \$1M - \$5M





Erie County Paving Program

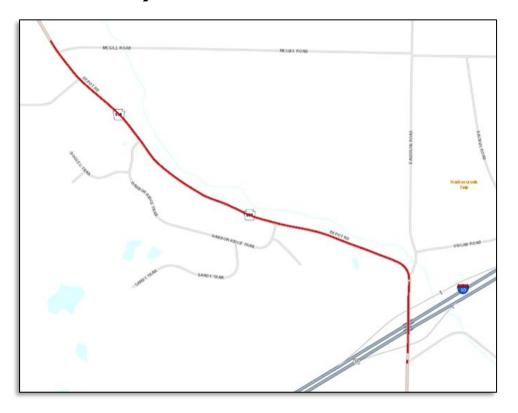
SR 531: Depot Road, Section 2 (ECMS #102468)

Resurfacing:

1.50 miles of reconstruction on State Route 531 (Depot Road) from Prindle Road to McGill Road in Harborcreek Township.

• Let: 03/14/2024

• Estimated Cost: \$10M - \$15M





Erie County Paving Program

US 19: Oliver Road to Rotunda Drive (ECMS #114067)

Resurfacing:

2.20 miles of resurfacing on US Route 19 (Peach Street) from Oliver Road to Rotunda Drive in Summit Township.

• Let: 03/14/2024

• Estimated Cost: \$1M - \$5M





Union City Boro TASA Project 2022 (ECMS #118368)

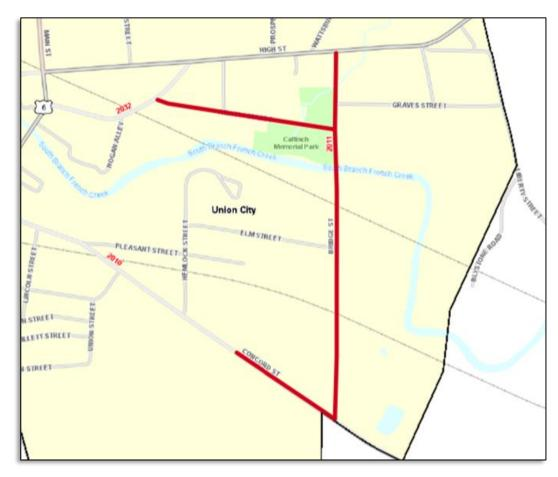
Pedestrian Facilities:

East side of Bridge Street from Concord Street to High Street (US Route 6), Willow Street from Bridge Street to Market Street, and a section of Concord Street from the school entrance to Bridge Street.

• Let: 03/28/2024

• Estimated Cost: \$500K - \$1M

• ANTP: 06/24/2024





Erie Local Bridge Waterproofing 2024 (ECMS #85362)

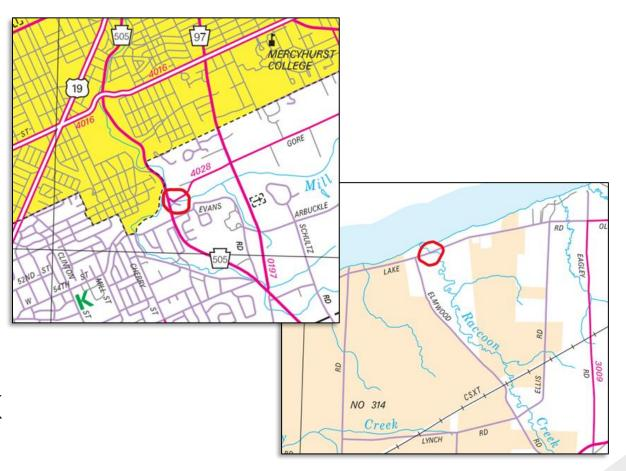
Bridge Preservation:

Two local bridges; Evans Road and Old Lake Road in Millcreek and Springfield townships.

• Let: 04/11/2024

• Estimated Cost: \$250K - \$500K

• ANTP: 05/27/2024





Nagle Road - LFAR 2023-2024 (ECMS #119001)

Resurfacing:

Nagle Road in Harborcreek Township.

• Let: 05/23/2024

• Estimated Cost: \$250K - \$500K

• ANTP: 08/19/2024





Erie County Bridge Program

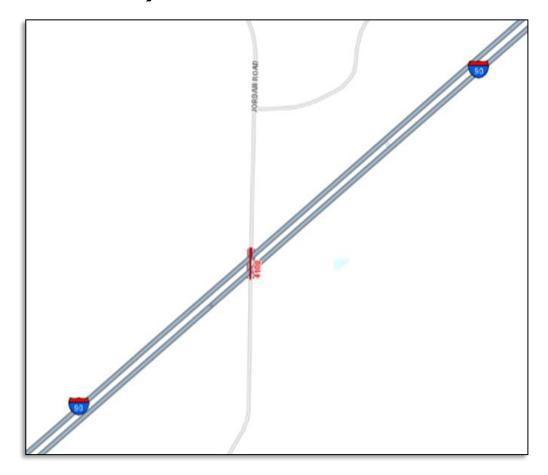
SR 4108: Jordan Road/I-90 (ECMS #47501)

Bridge Replacement:

State Route 4108 (Jordan Road) Bridge over I-90 (American Veterans Memorial Highway) in Harborcreek Township. The bridge is 260 feet in length.

• Let: 06/06/2024

• Estimated Cost: \$1M - \$5M





Old Route 99/ Lamson Run #1, #2, #3 (ECMS #78443)

Bridge Replacements:

Old Route 99 (T-480) three bridges over Lamson Run Tributary in McKean Township. The bridges are 25, 33, and 28 feet in length. ECMS #78443 is letting with #78444 and #78451.

• Let: 06/06/2024

• Estimated Cost: \$1M - \$5M

• ANTP: 09/02/2024





Erie County Bridge Program

Erie 2022 Bridge Shotcrete Group (ECMS #109893)

Bridge Preservation:

Two bridges; State Route 430 (Station Road) bridge over Mitchell Run and State Route 4024 (Robinson Road) bridge over Walnut Creek Branch. The bridges are 8 feet and 9 feet in length.

• Let: 07/11/2024

• Estimated Cost: \$250K - \$500K

• ANTP: 08/26/2024





Edinboro TASA project 2022 (ECMS #118365)

Pedestrian Safety:

Route 3006 (US Route 6; Waterford Street) from the edge of the business district to the Edinboro University entrance in Edinboro Borough.

• Let: 08/22/2024

• Estimated Cost: \$250K - \$500K

• ANTP: 11/18/2024





Erie County Bridge Program

Twenty Mile Creek Bridge (ECMS #613)

Bridge Rehabilitation:

US Route 20 (East Main Street) Bridge over Twenty Mile Creek in North East Township. The bridge is 376 feet in length.

• Let: 09/12/2024


• Estimated Cost: \$1M - \$5M

• ANTP: 10/28/2024





FOREST COUNTY





Forest County Paving Program

SR 62 (M01): SR 62: SR 3004 to SR127 (ECMS #116650)

Restoration:

0.51 miles of restoration on US Route 62 from State Route 3004 (Little Hickory Road) to State Route 127 (Main Street) in Hickory Township.

• Let: 03/14/2024

Estimated Cost: \$500K - \$1M





Forest County Paving Program

SR 666: SR 1003 to Warren County Line (ECMS #119820)

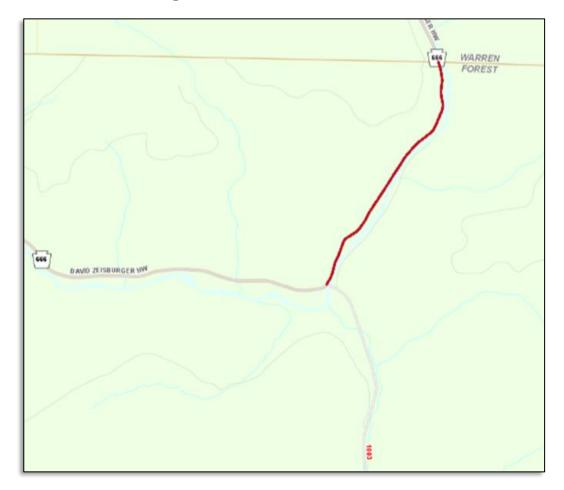
Restoration:

1.89 miles of restoration on State Route 666 (David Zeisburger Highway) from State Route 1003 (Blue Jay Creek Road) to the Warren County Line in Howe Township.

• Let: 04/18/2024

• Estimated Cost: \$500K - \$1M

• ANTP: 06/03/2024





MERCER COUNTY





Mercer County Local Program

Springfield Twp Multimodal Trail Phase 2 (ECMS #111435)



- Actual Let: 01/11/2024
- Apparent Low Bid: \$613,333 by C.H. & D. Enterprises Inc.
- ANTP: 04/08/2024



Mercer County Paving Program

SR 258: SR 208 to SR 58 (ECMS #119821)

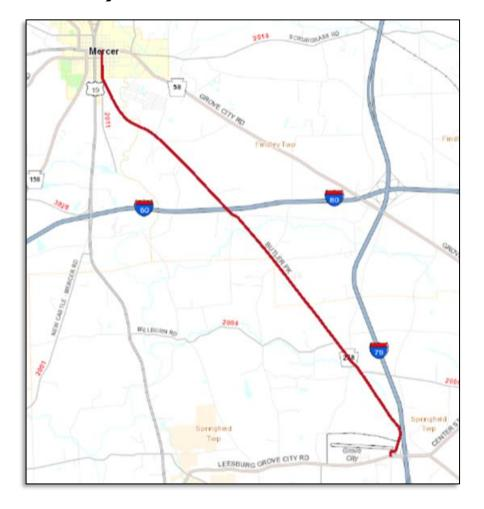
Highway Restoration:

7.41 miles on State Route 258 from State Route 208 (Grove City Leesburg Road) to State Route 58 (Diamond Street) in Springfield, Findley, and East Lackawannock townships and Mercer Borough.

• Let: 02/29/2024

• Estimated Cost: \$1M - \$5M

• ANTP: 04/15/2024





Mercer County Bike/Ped Program

State Street Pedestrian Improvements (ECMS #109077)

Pedestrian Facilities & Intersection Improvement:

State Route 3008 (State Street) from Boyd Drive to State Route 18 (Hermitage Road) and approximately 300' North and South on State Route 3025 (Buhl Farm Drive) in the City of Hermitage.

• Let: 03/14/2024

• Estimated Cost: \$1M - \$5M





Mercer County Bridge Program

SR 318 over I-376 Bridge Replacement (ECMS #120915)

Bridge Replacement: State Route 318 over Interstate 376 in Shenango Township. The structure is 218 feet in length.

• Let: 03/14/2024

• Estimated Cost: \$5M - \$10M

• ANTP: 04/29/2024





SR 18: SR 358 - Mill Hill Road (ECMS #109773)

Highway Restoration:

State Route 18 (College Avenue) from State Route 358 (Main Street) to Packard Avenue in Greenville Borough. Project will include MPMS #110764 as a child project.

• Let: 03/28/2024

• Estimated Cost: \$1M - \$5M

• ANTP: 05/13/2024





SR 18/SR 4005 Intersection (ECMS #109773)

Safety Improvement:

State Route 18 (Main Street) from State Route 846 (Orangeville Street) to State Route 58 (Mercer Street) in Greenville Borough. This project is MPMS #110764 and is being let under ECMS #109773.

• Let: 03/28/2024

• Estimated Cost: \$1M - \$5M

• ANTP: 05/13/2024





Sharpsville 2022 STU Grant - E. High Street (ECMS #119221)

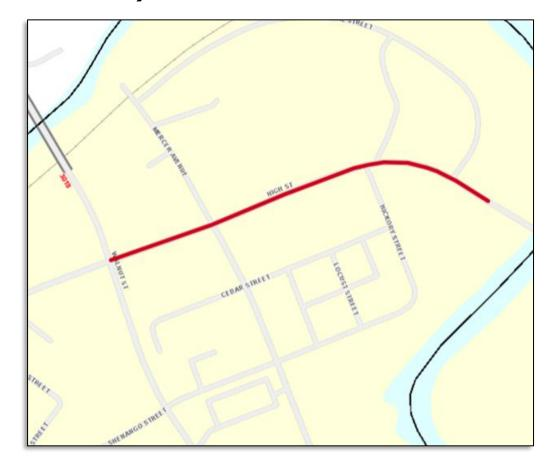
Transportation Enhancement:

East High Street from State Route 3018 (North Walnut Street) to Sharpsville Area Recreational Park in Sharpsville Borough.

• Let: 04/11/2024

• Estimated Cost: \$250K - \$500K

• ANTP: 07/08/2024





Hermitage 2022 STU Grant - Kelly Road (ECMS #119222)

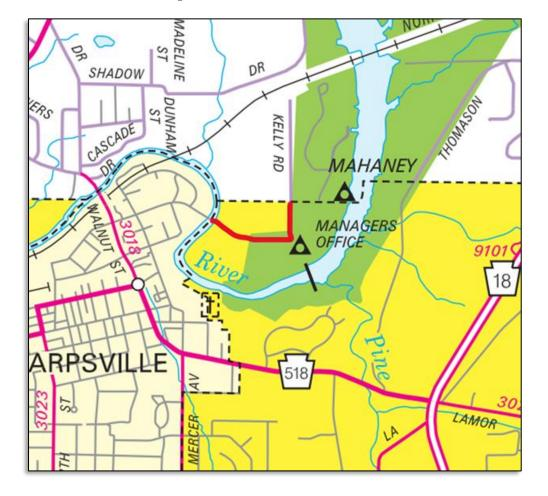
Transportation Enhancement:

This project includes bicycle and pedestrian facility improvements along Kelly Road in the City of Hermitage.

• Let: 04/11/2024

• Estimated Cost: \$250K - \$500K

• ANTP: 07/08/2024





Mercer County Bridge Program

SR 58: Main Street Bridge (ECMS #58003)

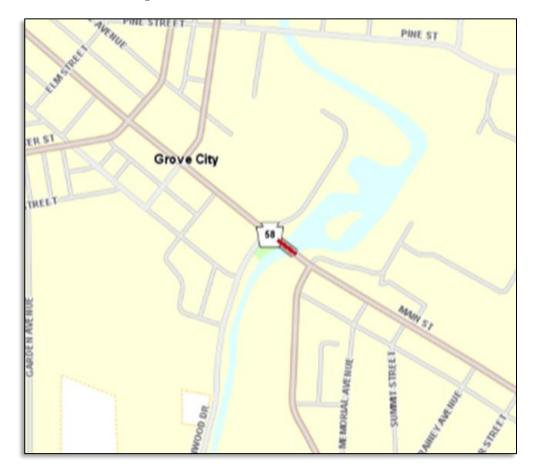
Bridge Rehabilitation:

State Route 58 (Main Street) bridge over Wolf Creek in Grove City Borough.

• Let: 04/18/2024

• Estimated Cost: \$1M - \$5M

• ANTP: 06/03/2024





Mercer County Safety Program

SR 358 & 8005 Ramp Safety Improvements (ECMS #119863)

Safety Improvement:

Realignment of the I-79 and State Route 358 Northbound and Southbound off ramps (State Route 8005) in New Vernon Township.

• Let: 05/23/2024

• Estimated Cost: \$1M - \$5M

• ANTP: 07/08/2024





Mercer County Bridge Program

SR 2017 Bridge/Cool Spring Creek (ECMS #1861)

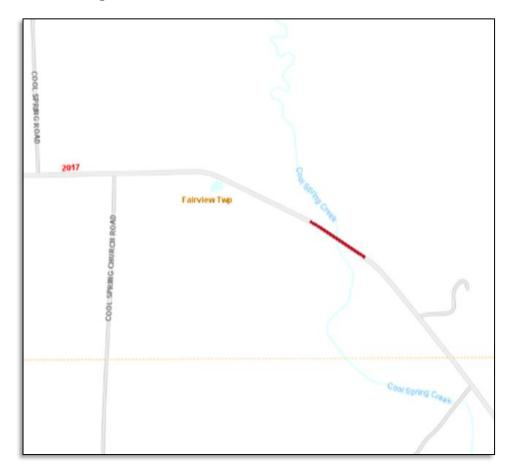
Bridge Replacement:

State Route 2017 (North Foster Road) bridge over Cool Spring Creek in Fairview Township. The bridge is 51 feet in length.

• Let: 06/06/2024

• Estimated Cost: \$1M - \$5M

• ANTP: 07/22/2024





McKinley Ave. Bridge - STU (ECMS #1693)

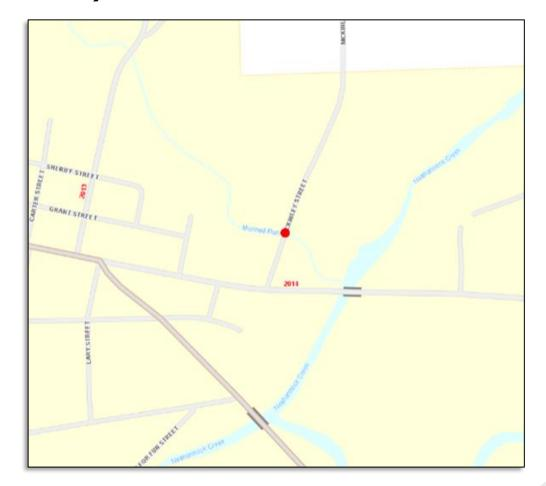
Bridge Replacement:

McKinley Avenue Bridge over Munnell Run in Mercer Borough. The bridge is 29 feet in length.

• Let: 06/13/2024

• Estimated Cost: \$500K - \$1M

• ANTP: 09/09/2024





Mercer County Bridge Program

SR 2014 Bridge over Wolf Creek (ECMS #1737)

Bridge Replacement:

State Route 2014 (Scrubgrass Road) Bridge over Wolf Creek in Wolf Creek Township. The bridge is 41 feet in length.

• Let: 06/13/2024

• Estimated Cost: \$1M - \$5M

• ANTP: 07/29/2024





SR 18: Roman to Wilson (ECMS #99878)

Resurfacing:

3.00 miles of resurfacing on State Route 18 (New Castle Road/Hermitage Road) from Roman Road to Wilson Road in Shenango Township and West Middlesex Borough.

• Let: 06/13/2024

• Estimated Cost: \$1M - \$5M

• ANTP: 07/29/2024





Mercer County Safety Program

SR 18 & SR 4006 Intersection (ECMS #110234)

Safety Improvement:

0.30 miles of safety improvements at the intersection of State Route 18 and State Route 4006 (Williamson Road) in Hempfield, West Salem, and Sugar Grove townships.

• Let: 07/11/2024

• Estimated Cost: \$500K - \$1M

• ANTP: 08/26/2024





Hosack Road (T-784) Bridges (ECMS #112678)

Bridge Replacement:

Two bridges on Hosack Road (T-784) over Yellow Creek Branch in Jackson Township. These bridges are 27 feet and 28 feet in length.

• Let: 07/11/2024

Estimated Cost: \$500K - \$1M

• ANTP: 10/07/2024





Gilmore Road (T-481) Bridges (ECMS #1665)

Bridge Replacement:

Two bridges on Gilmore Road (T-481) over Wolf Creek and Wolf Creek East Branch in Wolf Creek Township. These bridges are 64 feet and 43 feet in length.

• Let: 07/11/2024

Estimated Cost: \$500K - \$1M

• ANTP: 10/07/2024





Sharon 2022 STU Grant - E. State Street (ECMS #119220)

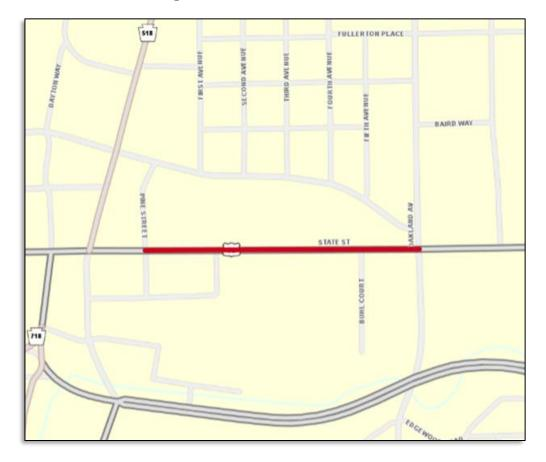
Transportation Enhancement:

1.03 miles of sidewalk and curb replacement on State Route 518 (US 62 & East State Street) from Oakland Avenue to Pine Street in the City of Sharon.

• Let: 08/22/2024

• Estimated Cost: \$500K - \$1M

• ANTP: 11/18/2024





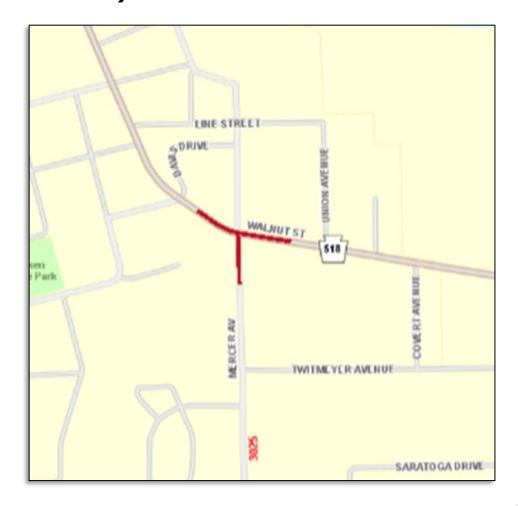
SR 518/3025 Intersection (ECMS #111157)

Intersection Improvement:

State Route 518 (South Walnut Street) and State Route 3025 (Mercer Avenue) in Sharpsville Borough. These improvements will include left turning lanes and signal upgrades. This project is being let with MPMS #99927 with ECMS #111157 as the lead.

• Let: 11/07/2024

• Estimated Cost: \$1M - \$5M





SR 518: Sharon to Sharpsville (ECMS #111157)

Restoration:

2.72 miles on SR 518 (Hall Avenue, Ridge Avenues, Main Street and Walnut Street) from Thornton Avenue to Pierce Bluffs Drive in the City of Sharon and Sharpsville Borough. This project is MPMS #99927 and is being let with ECMS #111157. With #111157 as the lead.



• Let: 11/07/2024

• Estimated Cost: \$500K - \$1M



SR 3020: SR 18 to SR 3011 (ECMS #98388)

Restoration:

0.58 miles of restoration on State Route 3020 (Lamor Road) from State Route 18 (Hermitage Road) to State Route 3011 (North Keel Ridge Road) in the City of Hermitage.

• Let: 11/07/2024

• Estimated Cost: \$1M - \$5M





<u>I-80: MM0 to MM5 – Reconstruct - #3</u> (ECMS #91569)

Reconstruction:

This project includes 10 miles (4 lanes) of reconstruction on I-80 (Z H Confair Highway) from the Ohio line to Mile Mark 5 (West Middlesex) in Shenango Township. Work includes highway reconstruction along with 5 bridge rehabilitations.



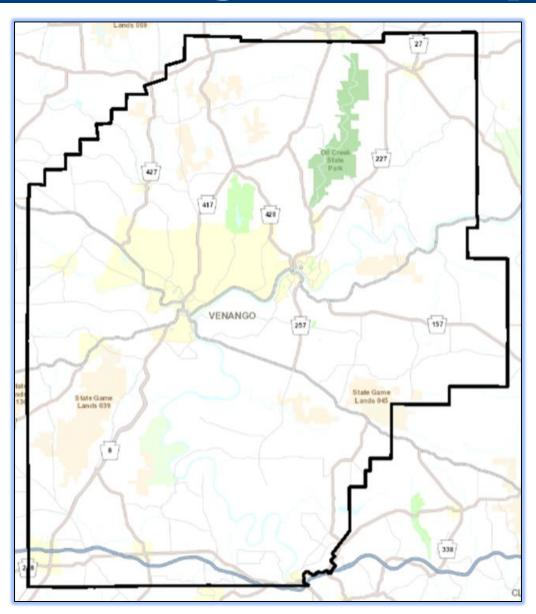
• Let: 12/12/2024

• Estimated Cost: over \$50M

• ANTP: 1/27/2025



Venango County





Venango County Local Program

City of Franklin LFAR 2023-2024 (ECMS #119193)

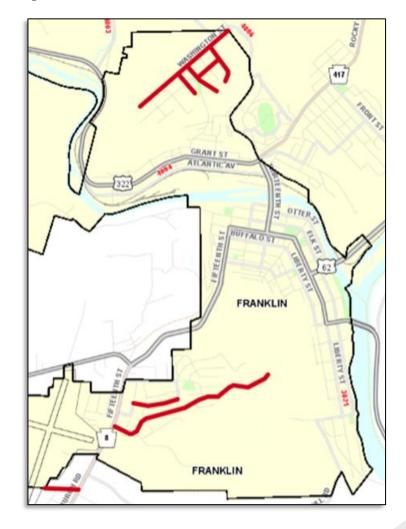
Resurfacing:

This project includes the resurfacing of eight roads (Evergreen Drive, Lincoln Street, Madison Street, Pinoak Drive, Taylor Street, Tyler Street, Washington Street, and Woodland Avenue) in the City of Franklin. Funding provided by the Local Federal Aid Route program.

• Let: 02/29/2024

• Est. Cost: \$250K - \$500K

• ANTP: 05/27/2024





Venango County Paving Program

SR 3026 (Georgetown Rd) & SR 208 (Barkeyville Rd) (ECMS #119823)

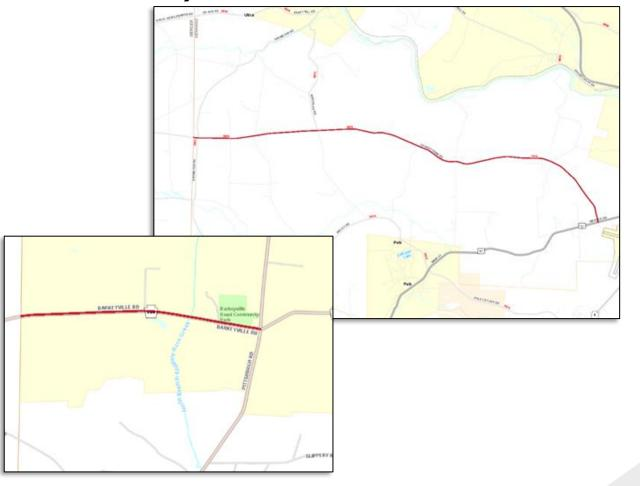
Resurfacing:

8.71 miles of highway restoration on State Route 3026 (Georgetown Road) from the Mercer County line to US 62 in French Creek Township and State Route 208 from the Mercer County line to State Route 8 in Irwin Township.

• Let: 02/29/2024

• Estimated Cost: \$1M - \$5M

• ANTP: 04/15/2024





Venango County Bridge Program

SR 3003 Bridges over I-80 EB & WB (ECMS #97364)

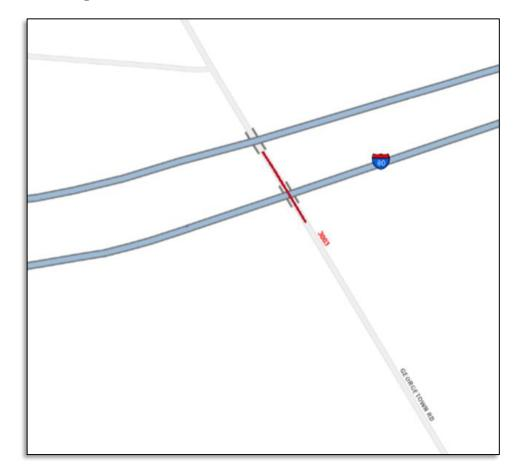
Bridge Preservation:

State Route 3003 (Georgetown Road) bridges over I-80 Eastbound & Westbound in Irwin Township. The bridges are 124 and 127 feet in length.

• Let: 03/14/2024

• Estimated Cost: \$1M - \$5M

• ANTP: 04/29/2024





Venango County Safety Program

SR 8 Slide (#2) (ECMS #113253)

Safety Improvement:

Repair of a slope slide on State Route 8 in Cherrytree Township.

• Let: 03/28/2024

• Estimated Cost: \$250K - \$500K

• ANTP: 05/13/2024





Venango County Paving Program

US 322: Whippoorwill Rd. - Clarion Co (ECMS #100171)

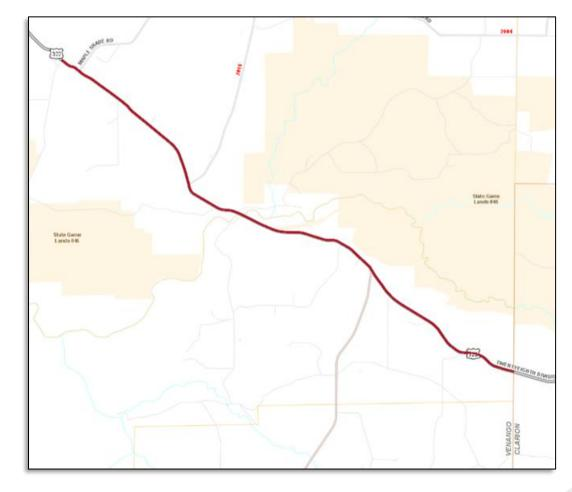
Resurfacing:

5.51 miles of resurfacing on US 322 (28th Division Highway) from Whipporwill Road to the Clarion County line in Rockland and Cranberry townships.

• Let: 04/11/2024

• Estimated Cost: \$5M - \$10M

• ANTP: 05/27/2024





Venango County Bridge Program

SR 2023 over Porcupine Creek (ECMS #2235)

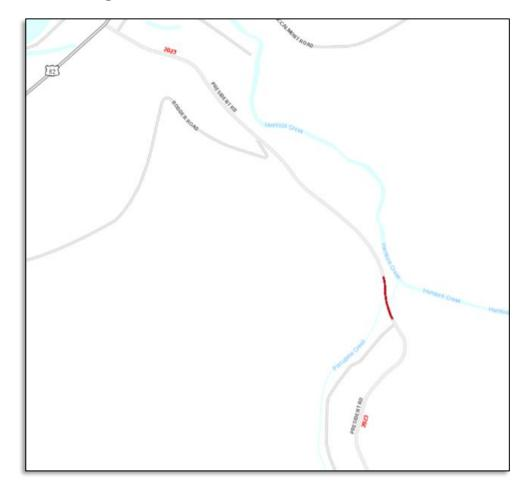
Bridge Replacement:

State Route 2023 (President Road) bridge over Porcupine Creek in President Township. The bridge is 45 feet length.

• Let: 06/06/2024

• Estimated Cost: \$1M - \$5M

• ANTP: 07/22/2024





Venango County Paving Program

SR 427: Factory – Deeter (ECMS #98524)

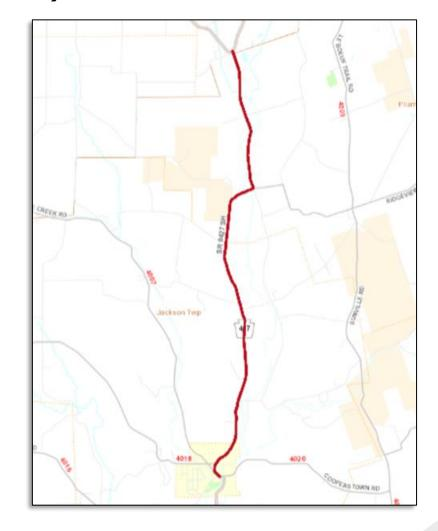
Resurfacing:

6.30 miles of resurfacing on State Route 427 (Bradleytown Road) from Factory Street to Deeter Road in Jackson and Plum townships and Cooperstown Borough.

• Let: 07/25/2024

• Estimated Cost: \$5M - \$10M

• ANTP: 09/09/2024





Warren County





SR 426 over Brokenstraw Creek Branch #3 (ECMS #74610)

Bridge Replacement:

State Route 426 (Garland-Spring Creek Road) bridge over Brokenstraw Creek Branch #3 in Springcreek Township. The bridge is 19 feet in length.

- Actual Let: 02/01/2024
- Apparent Low Bid: \$725,456 by Chivers Construction Company, Inc.
- ANTP: 03/18/2024





<u>James Morrison Bridge Rehabilitation Phase 2</u> (ECMS #110818)



Bridge Rehabilitation: SR 59 (Kinzua Road) over the Allegheny Reservoir in Mead Township. Work will include jacking of the bridge superstructure to fix tipped rocker bearings. The bridge is 1,813 feet in length.

• Let: 2/29/2024

• Estimated Cost: \$5M - \$10M

• ANTP: 04/15/2024

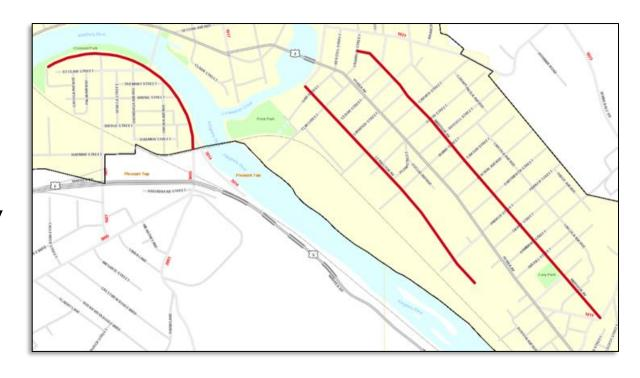


Warren County Local Program

City of Warren LFAR 2023-2024 (ECMS #119191)

Resurfacing:

Crescent Park Road, Lexington Avenue, and Madison Avenue including updates to subbase, drainage, curb ramps and pedestrian crossings in the City of Warren. Funding awarded through the Local Federal Aid Route Program.



• Let: 03/14/2024

• Estimated Cost: \$1M - \$5M

• ANTP: 06/10/2024



Warren County Paving Program

US 6: Sears Hill Road to Nelson Hills Road (ECMS #119826)

Resurfacing:

4.73 miles of resurfacing on US Route 6 from Sears Hill Road to Nelson Hill Road in Freehold and Pittsfield townships.

• Let: 05/23/2024

• Estimated Cost: \$1M - \$5M

• ANTP: 07/08/2024





SR 4004 Bridge over Pine Valley (ECMS #78945)

Bridge Rehabilitation:

Superstructure replacement on the State Route 4004 (Cornish Hill Road) Center Street Bridge over Pine Valley Brook in Columbus Township. The bridge is 40 feet in length. Project letting with MPMS #78952.

• Let: 06/20/2024

• Estimated Cost: \$250K - \$500K

• ANTP: 08/05/2024





SR 4015 Bridge over Mill Brook (ECMS #78945)

Bridge Rehabilitation:

State Route 4015 (Lottsville Niobe Road) bridge over Mill Brook in Freehold Township. The bridge is 46 feet in length. This project is MPMS #78952 and is letting with ECMS #78945 as the lead.

• Let: 06/20/2024

• Estimated Cost: \$250K - \$500K

• ANTP: 08/05/2024





SR 27: Matthews Run Bridge (ECMS #58298)

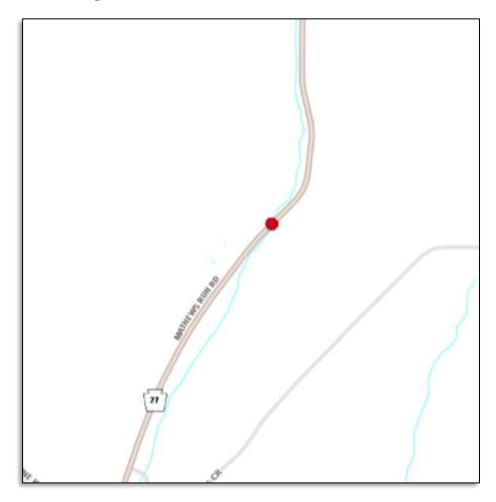
Bridge Replacement:

State Route 27 (North Main Street) bridge over Matthews Run in Sugar Grove Township. The bridge is 32 feet in length.

• Let: 08/22/2024

• Estimated Cost: \$500K - \$1M

• ANTP: 10/07/2024





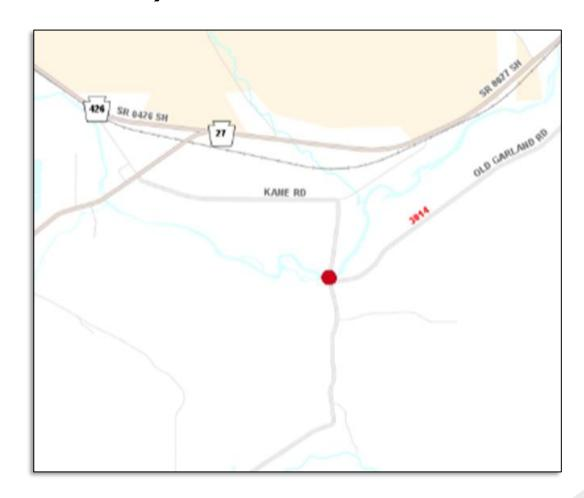
State Route 3014 Bridge (ECMS #97448)

Bridge Replacement:

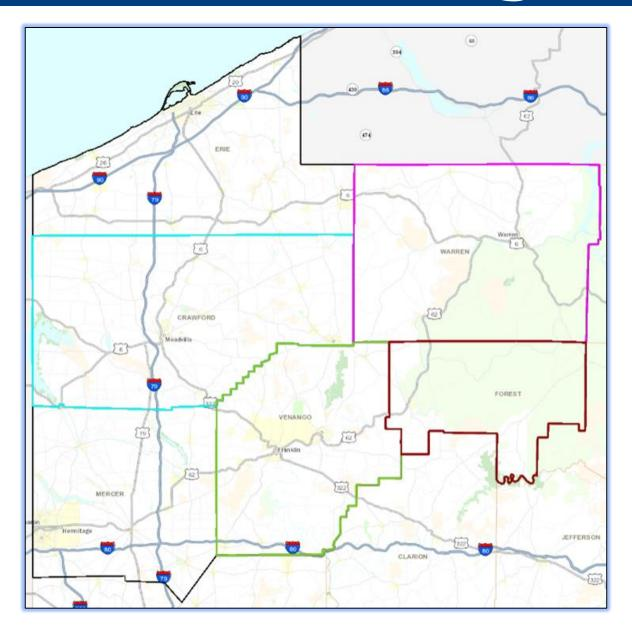
State Route 3014 (Kane Road)
Cole Hill Bridge over
Brokenstraw Creek in Pittsfield
Township. The bridge is 92 feet
in length.

• Let: 11/07/2024

• Estimated Cost: \$1M - \$5M









Northwest 2024 RPM (ECMS #113721)


Reflective Pavement Markers:

Replacement and repair of Reflective Pavement Markings on various state routes in various municipalities in Crawford, Erie, Forest, Mercer, Venango and Warren counties. Letting with this project are MPMS #114187 and #116194 with this being the lead project.

• Let: 03/14/2024

• Estimated Cost: \$250K - \$500K

• ANTP: 04/29/2024





On Demand Bridge Repair Contract – 2025 (ECMS #67098)



• Let: 10/24/2024

• Estimated Cost: \$1M - \$5M

• ANTP: 12/9/2024



2025-2026 Guide Rail Contract (ECMS #120947)




• Let: 11/07/2024

• Estimated Cost: \$5M - \$10M



2025-2026 Highway Lighting Contract (ECMS #120948)



• Let: 11/07/2024

• Estimated Cost: \$500K - \$1M



2025-2026 Districtwide Drilling Contract (ECMS #120946)



• Let: 11/07/2024

• Estimated Cost: \$1M - \$5M



QUESTIONS??

